

NETAJI SUBHAS OPEN UNIVERSITY

POST-GRADUATE COURSE Assignment — June-2020 **GEOGRAPHY**

Paper-IXA : Regions & Regional Problems of India

QUESTION PAPER CUM ANSWER BOOKLET

(Full Marks : 50)

(Weightage of Marks : 20%)

Special credit will be given for precise and correct answer. Marks will be deducted for spelling mistakes, untidiness and illegible handwriting. The figures in the margin indicate full marks.

Name (in Bl	ock Letter)	:	•••••		•••••										
Enrolment	No.]	
Study Centr	re Name :				•••••						C	ode :			
To be filled by the Candidate	Serial No. o question answered	f												TOTAL	
For Evaluator's only	Marks awarded														
Q.P. Code :	PA/3/IXA														
PG-ScAP-	17130								-	Signa	ture o	f Eval	uator	with Date	
NET LOSS OF LEVEL		I SUBHAS OPEN UNI POST-GRADUATE COURSE Assignment — June-2020 GEOGRAPHY						VERSITY STUDENT'S COPY							
	P	aper-	IXA	: Reg	ions	& Re	gion	al Pro	oblen	ns of	India				
Name (in Bl	ock Letter)	:			•••••		•••••	•••••	•••••	•••••		•••••			
Enrolment	No.														
Study Centre Name :								Code :							
Q.P. Code :	PA/3/IXA														
PG-ScAP-17130						Received Answer Booklet									

Signature with seal by the Study-Centre





জরুরি নির্দেশ / Important Instruction

আগামী শিক্ষাবর্ষান্ত পরীক্ষায় (T.E. Exam.) নতুন ব্যবস্থা অর্থাৎ প্রশ্নসহ উত্তর পুস্তিকা (QPAB) প্রবর্তন করা হবে। এই নতুন ব্যবস্থার সঙ্গে পরীক্ষার্থীদের অভ্যস্ত করার জন্য বর্তমান অনুশীলন পত্রে নির্দেশ অনুযায়ী প্রতিটি প্রশ্নের উত্তর নির্দিষ্ট স্থানেই দিতে হবে।

New system *i.e.* Question Paper Cum Answer Booklet (QPAB) will be introduced in the coming Term End Examination. To get the candidates acquainted with the new system, assignment answer is to be given in the specified space according to the instructions.

Detail schedule for submission of assignment for the PG Term End Examination June, 2020

1. Date of Publication : 20/06/2020 2. Last date of Submission of answer script by the student to the study : 19/07/2020 centre 3. : 16/08/2020 Last date of Submission of marks by the examiner to the study centre 4 Date of evaluated answer scripts distribution by the study centre to the students (Students are advised to check their assignment marks on the evaluated answer scripts and marks lists in the study centre notice board. If there is any mismatch / any other problems of marks obtained and marks in the list, the students should report to their study centre Co-ordinator on spot for correction. The study centre is advised to send the corrected marks, if any, to the COE office within five days. No changed / correction of assignment marks will be accepted after the said five days.) : 23/08/2020 Last date of submission of marks by the study centre to the 5. Department of C.O.E. on or before : 31/08/2020

এখানে কিছু লিখবেন না

Do Not Write Anything Here



3 / 16

Answer any *three* questions from Section – A. Question No. 7 in Section – B is compulsory.

Section – A

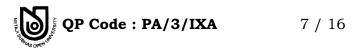
	Answer any three questions : $10 \times 3 = 30$
1.	Discuss the level of disparity between the states of India in terms of Infrastructure, Industrialization and Urbanization. 10
2.	Explain the flow and gravitational analysis employed in the demarcation of boundary of functional region. $5 + 5$
3.	State the problem of arid region in India and suggest its mitigation steps. 10
4.	Explain how Industrial regions have changed since 1991 in India. 10
5.	Mention the salient features of Nuclear regions and Regions of Isolation with suitable examples.
6.	Discuss the different schemes adopted by the Geographers and planners to divide India into planning regions. 10

First Answer :





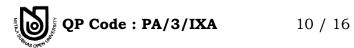




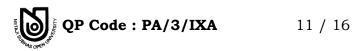
Second Answer :

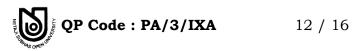






Third Answer :







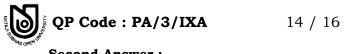
Section – B

7. Answer any *five* questions :

 $4 \times 5 = 20$

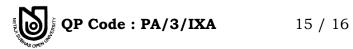
- a) Enumerate the role of population as a deciding factor of development of a region.
- b) State the problems of salinization specially along the coastal areas of West Bengal.
- c) How does landslide affect the livelihood of people in the Himalayan belt.
- d) Point out the role of macro, meso and micro planning regions in regional development.
- e) Identify any two flood prone areas in West Bengal and mention their problems.
- f) Divide India into different physiographic regions with their specific features.
- g) Specify the principal features of various zones that come under Coastal Regulation Zone (CRZ).
- h) Explain the reasons associated with ethnic conflict of tribal community of North-East India.
- i) How could soil and vegetation be taken as the variables for identification of formal region ?
- j) "Language as a region" Explain.

First Answer :



Second Answer :

Third Answer :



Fourth Answer :

Fifth Answer :

